LAKE TOYA BOAT CRUISE

Lake Toya (Toya-ko) forms a part of the Shikotsu-Toya National Park. It is a national park in the central part of the island of Hokkaido, Japan. There are many lakes and active volcanoes in the park. This is a caldera lake, the remains of a very large volcanic eruption that has hollowed out the ground, where the water is highly mineral rich. Sightseeing boats departing from Toyako Onsen Spa offer cruises around the lake, as well as the island in the middle of the lake, which has some tourist attractions. A near-circular lake 10 kilometers in diameter, Lake Toya is famed for the clarity of its water, and it never freezes in winter thanks to the geothermal activity of the region. Lake Toya was chosen as the location of the G8 Summit, which Japan hosted in the summer of 2008.

Bus transportation is available between Otaki Seminar House and Toyako Onsen Spa. Meet at the seminar house entrance at 1 pm (subject to change). The Toyako Onsen Spa Pier is about 1-hour drive away.

The bus will stop at the Roadside Station "Michi-no-eki Aputa" for bathroom break and shopping and will return to the seminar house at 5:40 p.m.

- a) Toyako Visitor Center http://www.toyako-vc.jp/en/
- b) 2000 Volcanic Ruins Park and Mt. Konpira Trail http://www.toya-usu-geopark.org/wp-content/uploads/2011/07/footpath_e_a.pdf
- c) Nakajima Islands http://www.toyako-vc.jp/en/midokoro/nakajima_area.html
- d) Michi-no-eki Aputa http://www.hokkaido-michinoeki.jp/en/michi-no-eki/308/

FEES & SAMPLE SCHEDULE

- FEES (pay on the site) ¥1,420/person (group discount ¥1,280/person)
- SAMPLE SCHEDULE

(A) REGULAR CRUISE: 50 minutes

Otaki (1pm)--Toyako Onsen Spa Pier (2pm)--Cruise Departure (2:30pm)--Cruise Arrival (3:20pm)--(walk to Toyako Visitor Center)--Pier (4 pm)


Otaki (1pm)--Toyako Onsen Spa Pier (2pm)--Cruise Departure (2:30pm)--Cruise Arrival (3:20pm)--(Volcanic Ruins Park & Mt. Konpira Trail)--Pier (4 pm)

(B) REGULAR CRUISE: 80 minutes

Otaki (1pm)--Toyako Onsen Spa Pier (2pm)--Cruise Departure(2:30pm)--Get off the boat for a walk in Nakajima Islands(2:55pm)--Get on the boat again (3:25pm)-

-Cruise Arrival(3:50pm)--Pier (4 pm)

^{*}The above figures are approximate, provided only as a guide.



Shikotsu-Toya National Park - Toyako Area

Shikotsu-Toya National Park is a national park designated in 1949 and located amidst the natural splendor centering on Lake Toya, Mt. Youtei, Noboribetsu, Lake Shikotsu and Jozankei. The Toyako Area is characterized by a rough yet familiar, varied nature, which unfolds in the surroundings of Lake Toya, which is well known as Japan's northernmost ice-free lake along with Lake Shikotsu, and Mt. Usu, which still continues rigorous volcanic activities.

Toyako Visitor Center

The Ministry of the Environment has established visitor centers in the 28 national parks across the nation with the aim of providing information on the nature and use of national parks. The Toyako Visitor Center is an exhibition and information supply facility where visitors can get acquainted with the natural environment of Lake Toya through an exhibition and explanations concerning the surrounding natural environment and flora and fauna therein.

[Lecture Room] 1F

The nature of the Toyako Area throughout the year is introduced using a 150inch high-definition television.



[View Corner] 2F

You can see the Konpira Crater-Remnants of the Disaster which were created by the 2000 eruption.



[Books Corner] 2F

You can check nature information on surrounding areas while enjoying the view of Lake Toya.



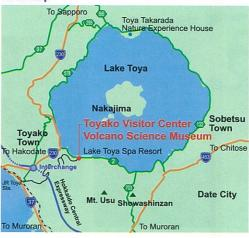
[Information Corner] 2F

Using a PC, you can closely study nature information on the Toyako Area with a 3D

screen and audio



Area Map





Access



Toyako Visitor Center


Facility Guide

Hours: 9:00 a.m. - 5:00 p.m. Closed: Dec. 31 - Jan. 1 142-5, Toyako Onsen, Toyako-cho, Abuta-gun, Hokkaido Tel: 0142-75-2555

URL: http://www.toyako-vc.jp

Free admission (Volcano Science Museum requires admission fees.) Free parking (capacity: 29 passenger vehicles and 12 buses)

* A tour guide will be available upon request.



Toyako Visitor Center





Ministry of the Environment



Field Information

Guidance on how to enjoy the fields by Lake Toya and an introduction of national parks across the nation are given.









Origin of Lake Toya

What-Is-This Table

The characteristics of Lake Toya, a caldera lake, and Mt. Usu, a still active volcano, are introduced through the history and mechanism of eruptions.




Graphic Tower

Introduction of Lake Toya

Aerial photos of Lake Toya spread across the floor. Above them stand posts describing Lake Toya's observation points and thus introducing the area.

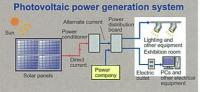


1/1,200 aerial photograph

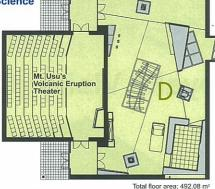


Utilization of natural energy sources

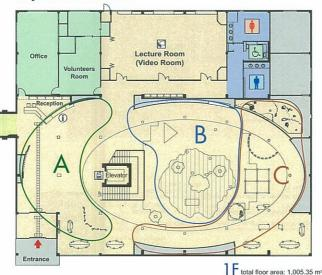
The facility has adopted a photovoltaic power generation system and a ground source heat recovery system in consideration of the needs to save energy and protect the environment.



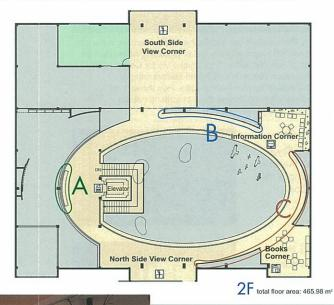
Volcano Science Museum



Toyako Visitor Center



The Center is a vaulted, two-story facility where explanatory panels, real specimens and threedimensional models are installed around the gigantic aerial photos of Lake Toya in the middle.



Volcano Science Museum

The Volcano Science Museum, connected with the

Toyako Visitor Center via the skywalk. introduces the volcanic activities of Mt. Usu, which erupts every 20 to 50 years.





Characteristics and relations of flora and fauna around Lake Toya are introduced, using beautiful photos and real specimens.



Diorama (living beings in winter)



Diorama (underground activities)

